1 - SATELLITE BROADBAND IN THE MOUNTAIN HUTS

The project is based on 3 excellent initiatives, in synergy with one another:

As further enhancement of the territories recognised as UNESCO world heritage sites, CAI Veneto, in collaboration with the Veneto Region, has developed a number of innovative "information" projects for the new generations, to stimulate their knowledge and safe visiting of the Dolomite mountain areas.

WHAT IS WHAT IS A TALKING **TRAIL**

THE TRAIL Z WHEN YOU ARE ON

.eldelieve won "alient priveger" and to ano wollot bne By following the instructions below you can activate

virtual contents. still at home, that your "backpack" is ready with all its the one you want to follow and check if possible while From the thematic itineraries available select

helping you follow the chosen trail in safety. formation for accident prevention, it will be useful for Mhen you reach your starting point, acces the in-the intervention of the intervent

.nesod off on the "talking trail" you have chosen.

.(sənonqbbah). how to access the contents: reading or listening (with for wich you will receive an acoustic warning, choose , At each stop (point of intersection or observation), 🗚 🔒

complete the chosen footpath, you should: tery life of your Smartphone for the time required to -jed mumixem and anure to ensure the maximum set and set of the se

1) Start with a fully charged battery;

packground; 2) Turn off all other applications opened in the

consumption of the screen. keeps your attention on the path and limits the energy 3) Listen to the audio guide with the earphones, this

tion has not been completed. the App, you must stop in a safe place until the opera-If you need to read the contents or view the photos in

.disq adi no backpack, it may be useful while stopping at the Huts It is also suggested to bring the battery charger in the

ENJOY THE TRAIL!

your cell-phone concerning the landscape, orientation and culture, to complete your splendid excursion.

Along the route you can re-

DOWNLOAD THE APP **IT'S FREE!**

TRIP AT HOME PREPARE YOUR

motivation for your plans. rounds the trail you have chosen, you will have greater omorphological features and the landscape that suritinerary in advance, as well as the historical and geuseful way of preparing for your trip: if you know the e si əbiuƏ oibuA əht ot pninəteil bne səpemi bne stxət rary have already been downloaded. Consulting the always works only if the contents of the chosen itinecoverage from your telephone operator; otherwise it ment for consulting even off-line, when you have good The "Talking Trails" application is an excellent instru-

USEFUL ADVICE FOR SETTING OFF SAFELY

;eves) vou leave; mory aid to consult will be an excellent metable for the chosen itinerary; this a check list of equipment "not to forget", suipreparation and safety of your trip. It has The Application has some reserved functions for the

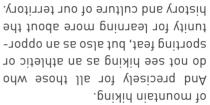
could threaten your safety. foreseen circumstances that unpleasant surprises or unthe trail so as not to have how to behave along as a precaution and tell you what to do Region: this will by CAI - Veneto Joelong enuoi2 & epimAnp - ejno M from the uəyei səl -un to teil e •

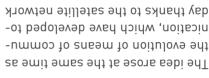




TALKING TRAILS dd∀


This APP is intended for all lovers





identify the position of your Smartphone; this position Thanks to this network it is nearly always possible to in areas that until very recently were almost isolated.

ordinates of the place where it is. is determined by taking the GPS co-



:se dous semedt ofni The contents proposed are divided sed "speaking" trail.

- Logistics and geography
- adecsp - մեօլօզչ, ցеօтограстра (Հեօմ հետև
- -history and anthropology
- accident-prevention and safety in he mountains
- This is all accessible by:
- -simply reading the texts
- Listening to recordings with headphones
- -viewing images and video clips





2 - THE THEMATIC TALKING TRAILS



3 - MONTAGNA AMICA E SICURA

















COME AND FOLLOW... LON POPER

WITH THE AUDIO GUIDE NG





THE ANELLO DEL VALLÒN POPÈRA



MINIMUM HEIGHT: 1957 mt

MAXIMUM HEIGHT: 2.352 mt

TRAVEL TIME CLOCKWISE: 3h:00

TRAVEL TIME COUNTER-CLOCKWISE: 3h:00

THE SPEAKING POINTS ON THE ITINERARY


- BERTI HUT
- FORMER SALA HUT
- BELVEDERE
- CRODA SORA I COLESEI
- FORCELLA POPÈRA
- LAKE POPÈRA

1. BERTI HUT



The Antonio Berti Hut is the starting point of the Anello del Vallón Popèra, we are in the North-East Dolomites, in the province of Belluno and the municipality of Comelico Superiore.

2. FORMER SALA HUT



We are close to the eastern edge of the Crestòn Popèra in a particularly panoramic position overlooking Val Padòla and the Upper Comelico. mon

3. BELVEDERE

۲



We are in a particularly panoramic point: in front of us is the imposing rocky barrier that stretches from Cima Bagni at 2983 m on the left to the Campanili di Popèra at 2657 m, Cima Popèra 2964 m, Monte Popèra 3046 m, Cresta Zsigmondy 2998 m, Cima Undici 3092 m, Passo della Sentinella 2717 m, Croda Rossa 2965 m and Pala di Popèra 2582 m on the right.

4. CRODA SORA I COLESEI

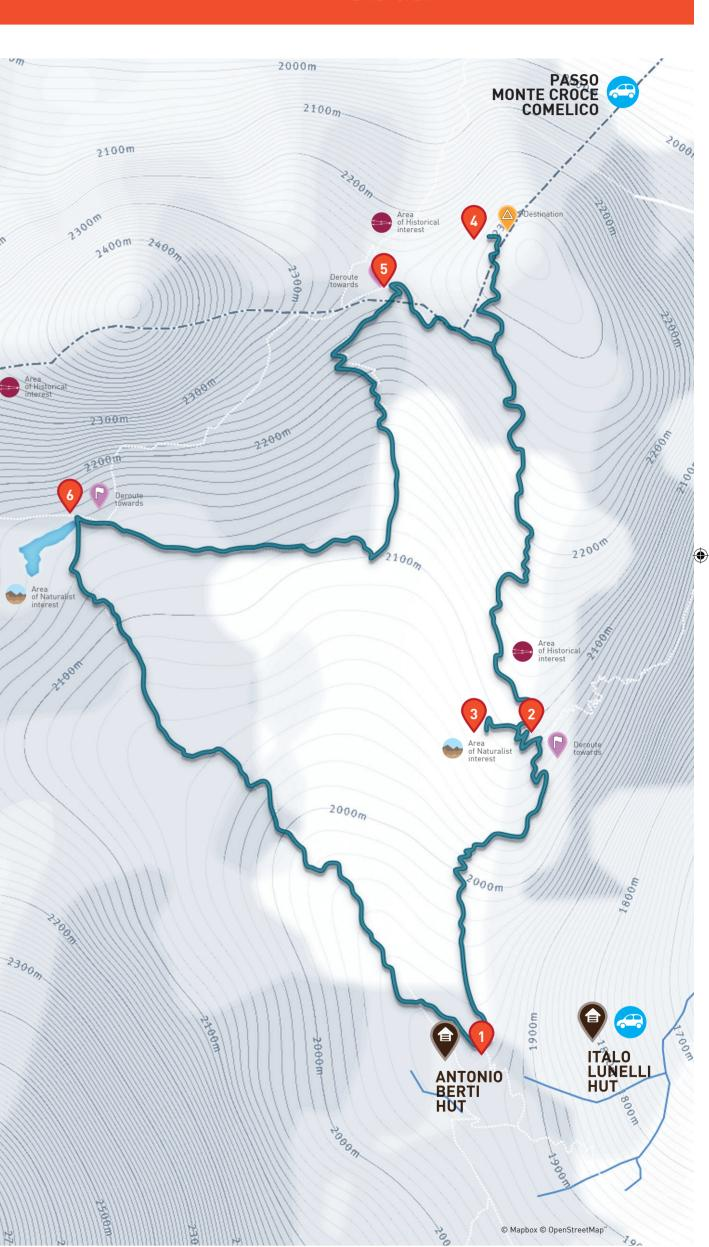


The view that greets you from the peak you have just reached is spectacular, westward and southward, with a splendid panorama from left to right - from Cima Bagni at 2983 metres to Campanili di Popèra, from Guglie to Fulmini, from Cima Popèra to Monte Popèra at 3046 metres, from Cresta Zsigmondy to Cima Undici at 3092 metres - all the way to Passo della Sentinella.

5. FORCELLA POPÈRA



This spectacular site, in addition to offering wonderful views of the surrounding





peaks, was an important strategic point during World War I, as we can see from the many tunnels and trenches still clearly visible, and which in some cases can also be visited.

6. POPÈRA LAKE



We are in a particularly panoramic point: in front of us is the imposing rocky barrier that stretches from Cima Bagni at 2983 m on the left to the Campanili di Popèra at 2657 m, Cima Popèra 2964 m, Monte Popèra 3046 m, Cresta Zsigmondy 2998 m, Cima Undici 3092 m, Passo della Sentinella 2717 m, Croda Rossa 2965 m and Pala di Popèra 2582 m on the right.



۲

Area of Geological

interest